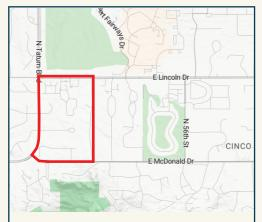
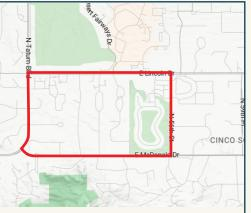
Paradise Valley Hiking & Biking Trails



2 MILE TRAIL

- TAKE A WALK OR JOG
- Right on Lincoln Dr. for 0.2 miles
- Right on 51st place
- Right on McDonald Dr.
- Go west for 0.5 miles and turn right on Tatum blvd.
- Right on Lincoln Dr. to head back to the resort.



3.25 MILE TRAIL JOGGING LOOP

- Right on Lincoln Dr. and proceed east for 0.7 miles
- At stop light, turn right on to 56th St.
- Right on McDonald Dr.

•

- Right on Tatum Blvd.
- Right on Lincoln Dr. to head back to the resort.



4 MILE TRAIL

PICTURESQUE MOUNTAIN VIEWS

- Right on Lincoln Dr.
- At stoplight, cross Lincoln Dr. to Desert Fairways Dr. (veer to the left) and follow for 1 mile
- Right on Shadow Mountain Rd.
- Left on Road Runner Rd. for 1 mile
- Left on Tatum Blvd.
- Follow sidewalk for 1.5 miles to the resort



THE ARIZONA CANAL IDEAL FOR LONG BIKE RIDES OR RUNS

The canal is one of the area's longest multi-use trails. From end to end it is 40 miles of paved graveled surface. It's recommended to drive to this location.

- Right on Lincoln Dr. for 0.1 miles
- Right on N. 51st Pl. for 0.5 miles
- Left on E. McDonald Dr., head 3.3 miles past Scottsdale Rd. to entrance of the canal.



CHOLLA TRAIL ON CAMELBACK MOUNTAIN INCLINE HIKE

This 1.5 mile trail (one way) is deemed as a moderate difficult hike with an elevation gain of 1200 feet and becomes a challenging and technical assent at the ridgeline.

- Right on Lincoln Dr.
- Right on Invergordon Rd. for 0.7 miles
- Right on Cholla Ln to trail head



ECHO CANYON TRAIL ON CAMELBACK 10-15 MINUTE WALK FROM RESORT

This is a tremendous and difficult trail recommended for experienced hikers only with elevation gain of 1,264 feet. Trail length to summit is 1.2 miles, one way.

- Left on Lincoln Dr.
- Left of 44th Street/Tatum Blvd.
- Left on McDonald Dr. for 0.2 miles to trail head



Every hiker needs to know these tips to stay safe and comfortable on the trail.

Bring at least 32 oz. of water for every hour you plan on hiking, 2 liters if you plan on a full hike.

- Stay on the trail and hike with someone, not alone.
- Remain with your party at all times.
- Inform someone of your hiking plans before you leave.
- Bring a fully charged cell phone with you.
- If in distress, stay calm, call 911 and wait for help.

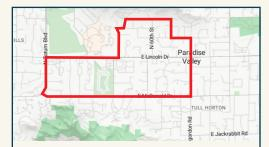
• Choose the hike best suited to your fitness level: Options, such as walking along the base of Camelback Mountain are available, as well as other trails in the area that you may enjoy.

Wear proper footwear such as hiking or all terrain shoes or sneakers.
May-September: Hiking is not recommended during these months due to risk of heat exposure and fatal weather conditions.

October – April: Hiking is recommended at dawn to minimize risk of heat exposure.

• Hikes on all trails in Arizona are done at one's own risk. Beginners should not attempt hikes on Camelback Mountain, Piestewa Peak or Pinnacle Peak since trails may be steep and treacherous. All trails may present hot and dry conditions. The desert has extreme temperatures from high heat, to cool weather and rain. Be sure to check the weather before heading out for the day and be sure to drink plenty of water to avoid dehydration.

Omni Scottsdale does not encourage hiking from May to September due to risk of heat exposure and fatal weather conditions.



7 MILE TRAIL

PERFECT FOR A BIKE RIDE OR JOG

- Right on Lincoln Dr.
- Left on Dutchman Rd.
- Right on Joshua Tree Ln.
- Left on 57th Place and head uphill
- Right on Indian Bend Rd.
- Right on 62nd Street
- Left on Cactus Wren Rd.
- Right on Invergordon Dr.
- Right on McDonald Dr. for 2 miles
- Right on Tatum Blvd.
- Right on Lincoln to arrive at resort.



MUMMY MOUNTAIN

9 MILE BIKE RIDE WITH VARIOUS DESERT VIEWS

- Turn right on Lincoln Dr.
- Cross Lincoln Dr. to Desert Fairways Dr. (veer to the left)
- Turn right on Shadow Mountain Rd.
- Turn right on Road Runner Rd.
- Turn left on 54th St.
- Turn right on Royal Palm Rd.
- Left on 56th St.
- Turn right on Mockingbird Ln.
- Right on N. 68th St.
- Right on McDonald Dr.
- Right on 52nd Pl.
 - Left on E. Lincoln Dr.

<image>

GUIDED HIKES TO CAMELBACK MOUNTAIN

Saturdays | Meet At Crave Café Patio \$30 Per Resort Guest | \$35 Per Local Guest

Join our Omni Hiking Guide on a three-hour, expert-led journey and explore the beauty of the Sonoran Desert from the trails of iconic Camelback mountain. Omni Hiking Guides know Camelback Mountain dangers and are CPR and first aid certified to provide an educational and safe guest experience. Hikers are advised to arrive hydrated and wear proper attire, footwear and sunscreen. Water is provided. Snacks are not included, but may be purchased separately at Crave Café. Flip flops and sandals are not permitted. Shuttle transportation to the trail is not provided. Reservations are recommended: (480)-627-3020 **BEGINNING OCTOBER 5, 2024**

Depart at 7:00A.M.

NOVEMBER - MARCH Depart at 8:00A.M.

APRIL - MAY Depart at 7:00A.M.

